

Appendix A

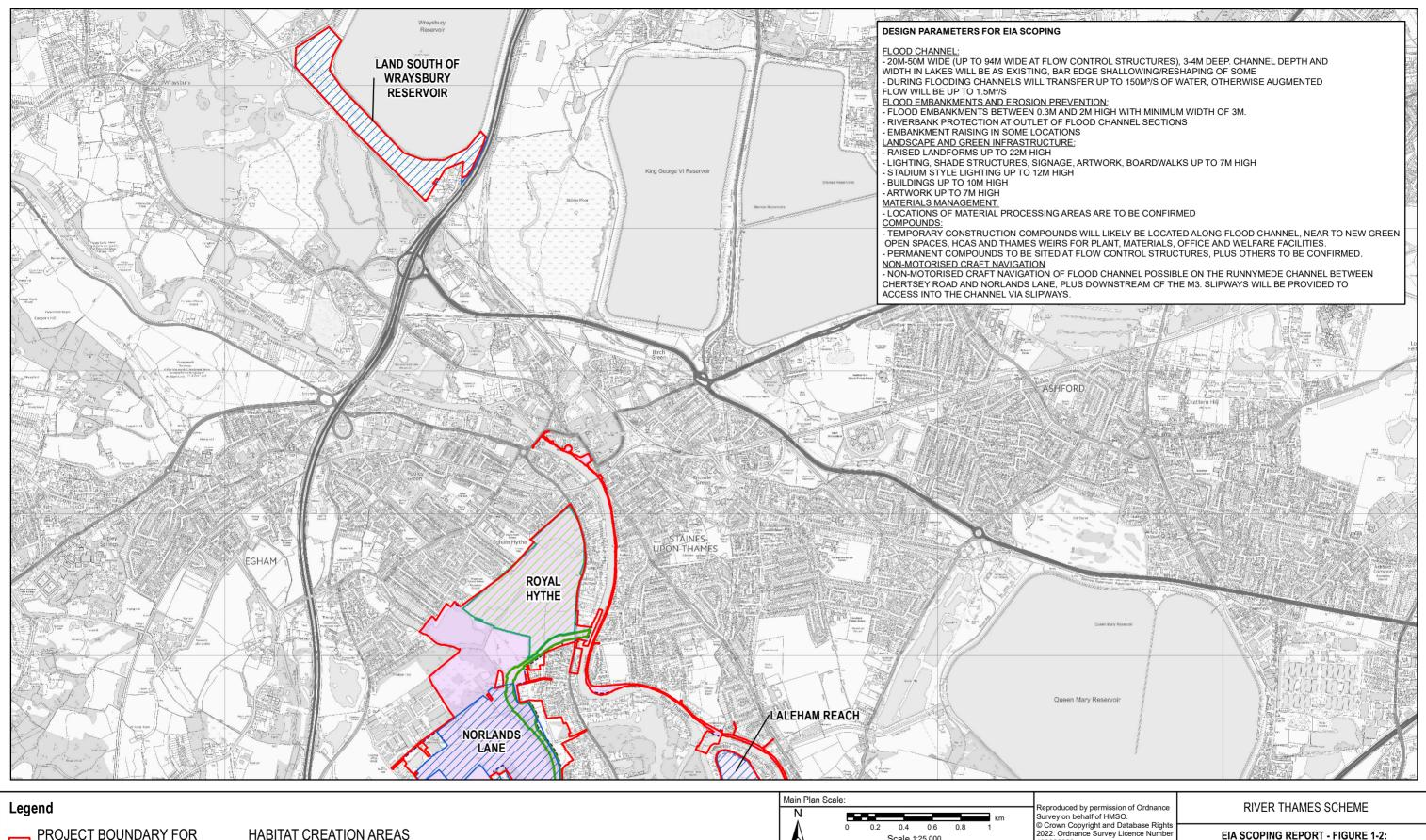
Figures – Package 1

Figure Number	Figure Title	Number of Sheets	Package
Introduction			
Figure 1-2	Project Overview	3	1
Legislative and Policy	Context		
Figure 2-1	Local Authorities	3	1
Project Description			
Figure 4-1	Project Design	2	1
Figure 4-7	Sunbury Weir Preferred Design	1	1
Figure 4-8	Molesey Weir Preferred Design	1	1
Figure 4-9	Teddington Weir Preferred Design	1	1
Air Quality			
Figure 6-1	Air Quality Study Areas	1	1
Figure 6-2	Air Quality Management Areas	1	1
Figure 6-3	Mean NO2 Results	1	1
Figure 6-4	Mean NO2 Concentrations from UK AIR Maps	1	1
Figure 6-5	PM ₁₀ Concentrations	1	1

Figure 6-6	PM _{2.5} Concentrations	1	1			
Biodiversity						
Figure 7-1	Statutory and Non-Statutory Sites within 2km	5	1			
Figure 7-2	Statutory Sites within 10km	2	1			
Climatic Factors						
Figure 8-1	Climatic Factors Study Area	3	2			
Cultural Heritage, Arch	Cultural Heritage, Archaeology and Built Heritage					
Figure 9-1	Archaeological Potential	3	2			
Figure 9-2	Heritage Assets	3	2			
Figure 9-3	Figure 9-3 Archaeological Survey Stages		2			
Flood Risk	Flood Risk					
Figure 10-1	Flood Risk Zones	3	3			
Health	Health					
Figure 11-1	Census Wards	1	3			
Landscape and Visual						
Figure 12-1	Existing GI Connections	3	3			

Figure 12-2	Land Based Designations	6	3
Figure 12-3	Landscape Character Areas	1	3
Figure 12-4	LVIA Study Area and Viewpoints	8	3
Figure 12-5	Published Landscape Typology	1	4
Materials and Waste			
Figure 13-1	Materials and Waste Baseline Information	3	4
Noise and Vibration			
Figure 14-1	Noise Monitoring	13	4
Socio-Economics			
Figure 15-1	Socio-Economic receptors	3	4
Figure 15-2	Population Density	1	4
Figure 15-3	Recreational Receptors	3	5
Figure 15-4	Indices of Multiple Deprivation	1	5
Soils and Land			
Figure 16-1	Landfill Sites	3	5
Figure 16-2	Superficial Geology	3	5

Figure 16-3	Bedrock Geology	3	5
Figure 16-4	Soilscapes	3	6
Figure 16-5	Agricultural Land Classifications	3	6
Traffic and Transport			
Figure 17-1	igure 17-1 Traffic Study Area		6
Water Environment			
Figure 18-1	Surface Water bodies	3	6
Figure 18-2 Water Framework Directive Water bodies		4	6
Figure 18-3	igure 18-3 Groundwater Water bodies		7



PROJECT BOUNDARY FOR **EIA SCOPING**

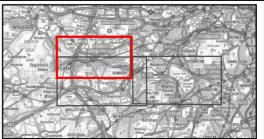
RUNNYMEDE CHANNEL

NEW GREEN OPEN SPACE UNDER CONSIDERATION

HABITAT CREATION AREAS (HCA) UNDER

LANDSCAPE FEASIBILITY PARAMETER

CONSIDERATION



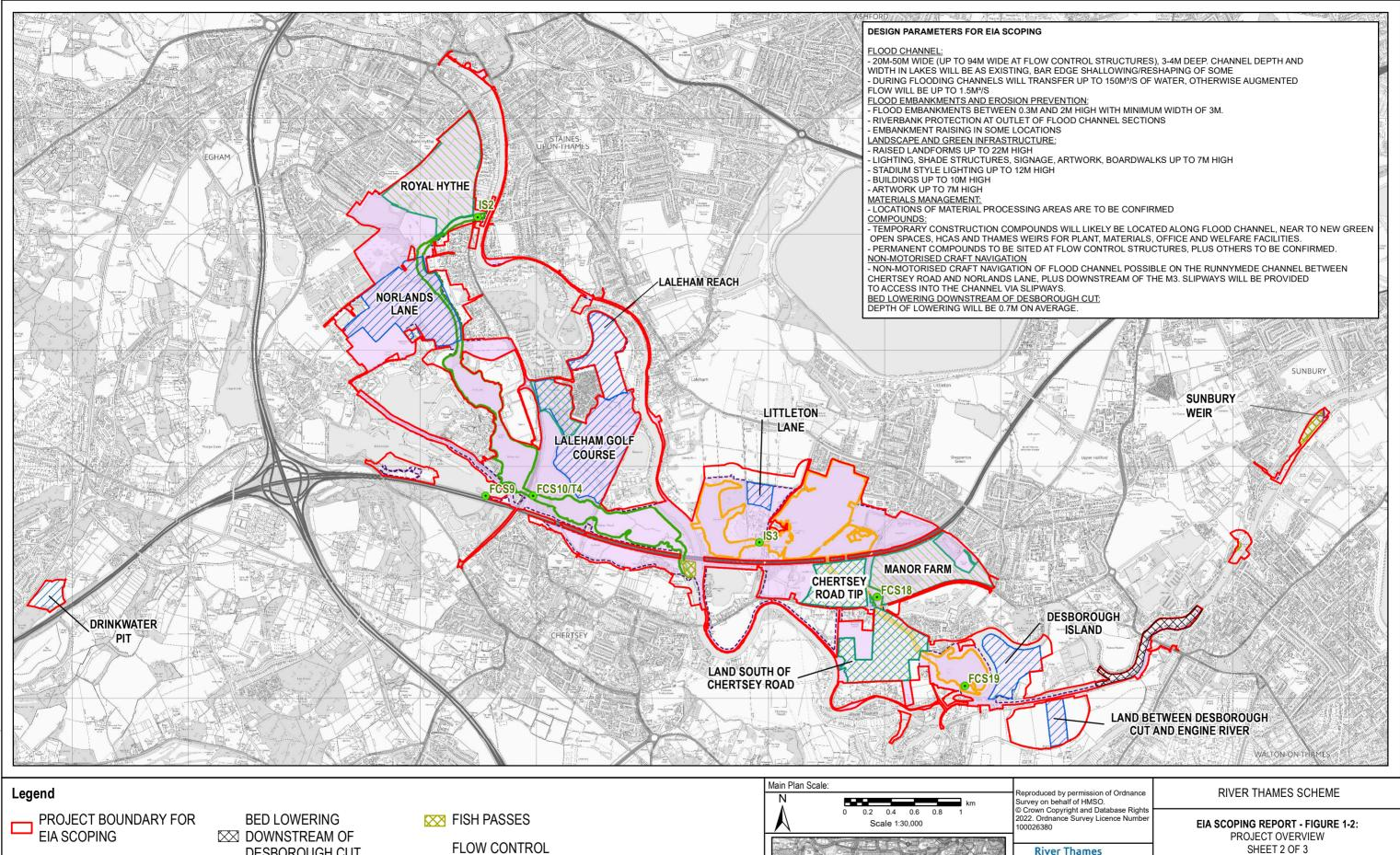


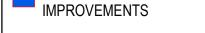
A GALLIFORD TRY & BINNIES

PROJECT OVERVIEW SHEET 1 OF 3

	P01	TW	KQ	KQ	VL	11/08/2022	FOR INFORMATION	
	P02	AT	WH	VL	EB	31/08/2022	FOR REVIEW AND COMMENT	
_	P03	MA	WH	VL	EB	22/09/2022	FOR INFORMATION	
	Rev.	Drawn	Chkd	Rvwd	Apprvd	Date	Description	
	Status: S3							
Designed by: WH Date: 08/22						Revision: P03		

cale: 1:25,000 Project Number: 123703 Drawing Number: ENVIMSE500260-GBV-ZZ-3ZZ-DR-EN-10075





RUNNYMEDE CHANNEL

SPELTHORNE CHANNEL

THAMES WEIR CAPACITY

DESBOROUGH CUT

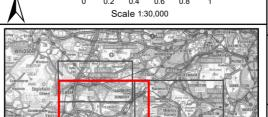
CONSIDERATION

NEW GREEN OPEN SPACE UNDER CONSIDERATION

HABITAT CREATION AREAS (HCA) UNDER

 STRUCTURE WITH FISH PASSAGE

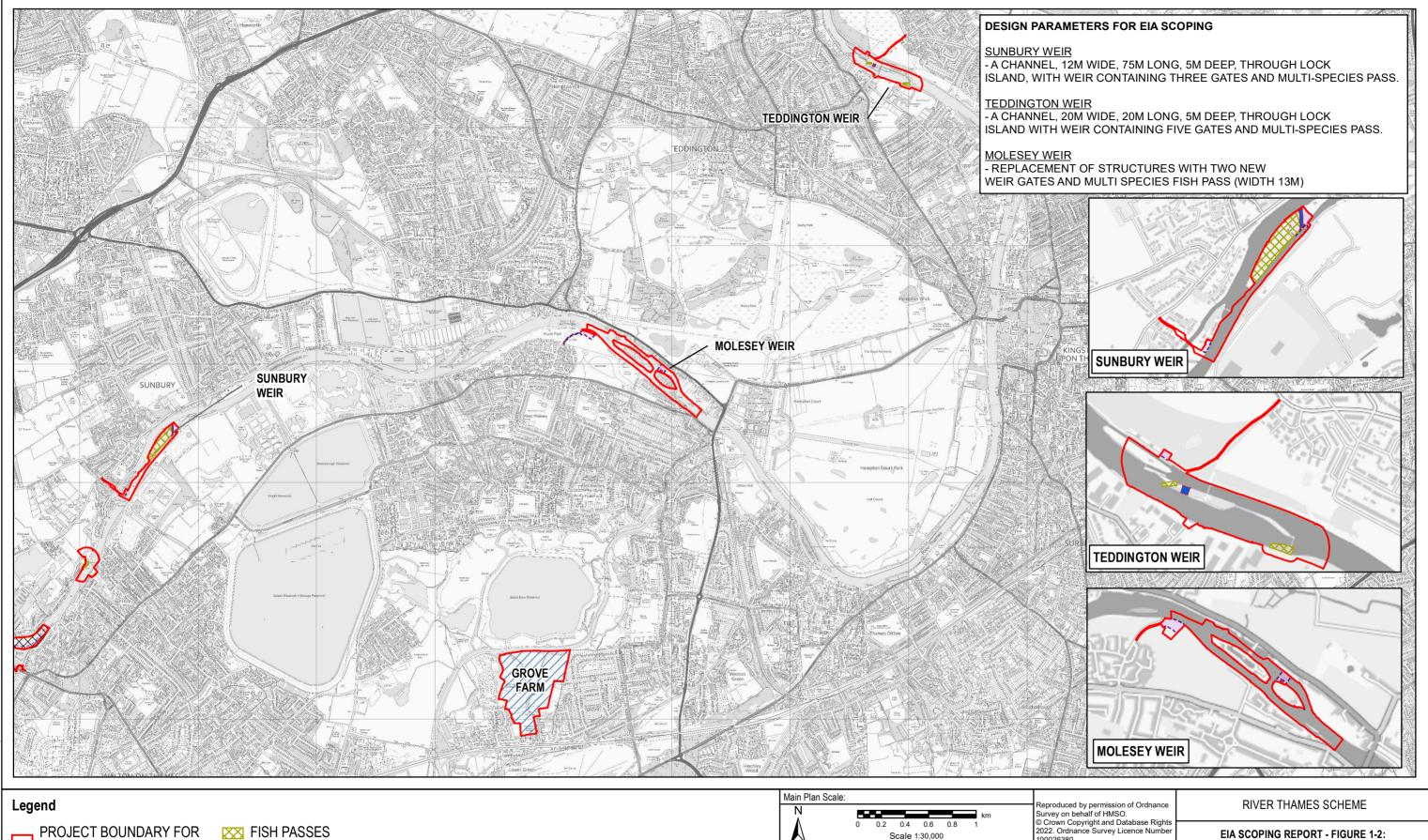
LANDSCAPE FEASIBILITY PARAMETER





& BINNIES

JOINT VENTURE Scale: 1:30,000 Project Number: 123703 Drawing Number: ENVINSE500260-GBV-ZZ-3ZZ-DR-EN-100



PROJECT BOUNDARY FOR EIA SCOPING

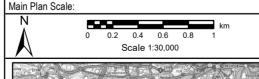
THAMES WEIR CAPACITY **IMPROVEMENTS**

BED LOWERING DOWNSTREAM OF **DESBOROUGH CUT** FISH PASSES

LANDSCAPE FEASIBILITY PARAMETER

HABITAT CREATION AREAS

(HCA) UNDER CONSIDERATION





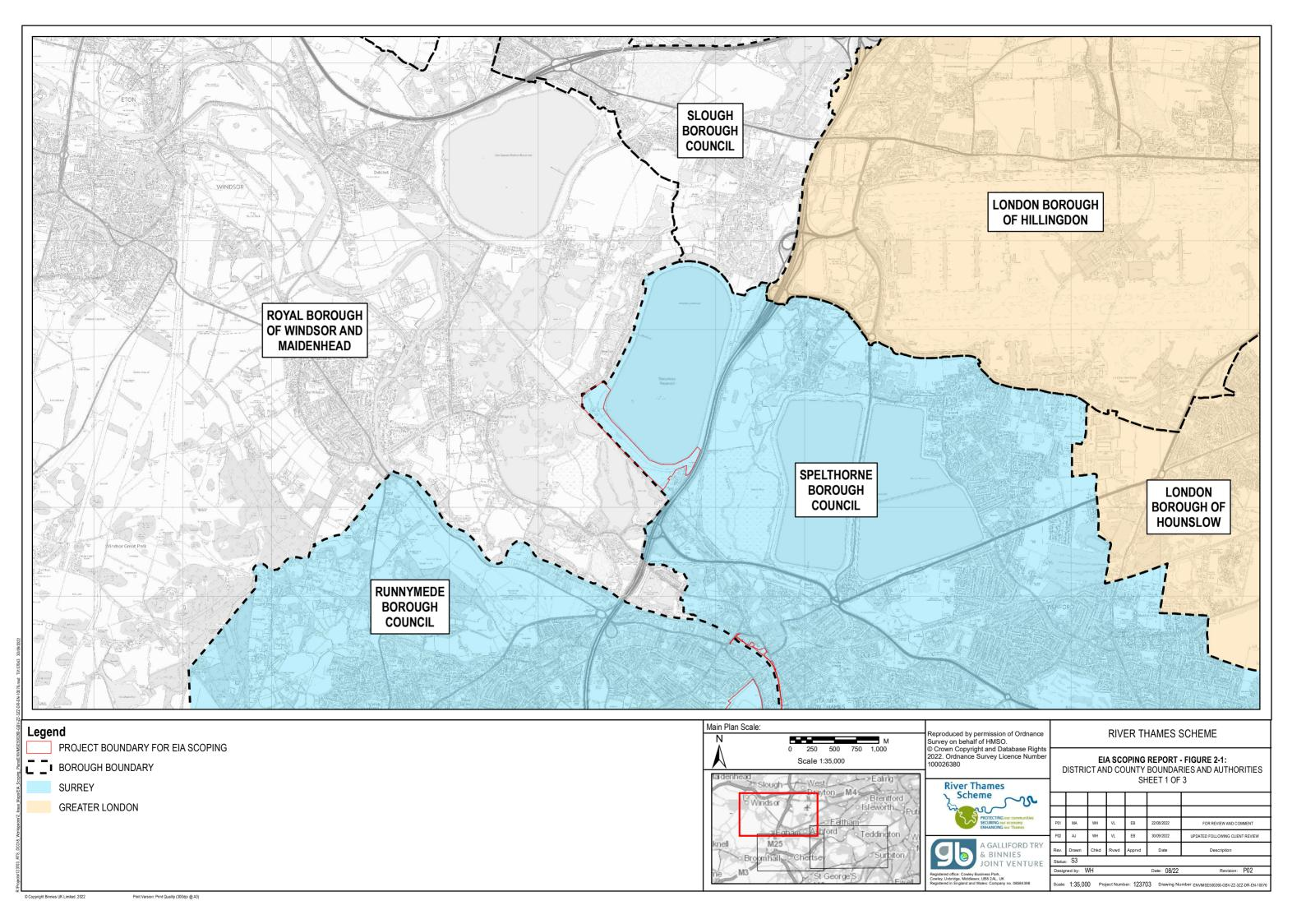
River Thames

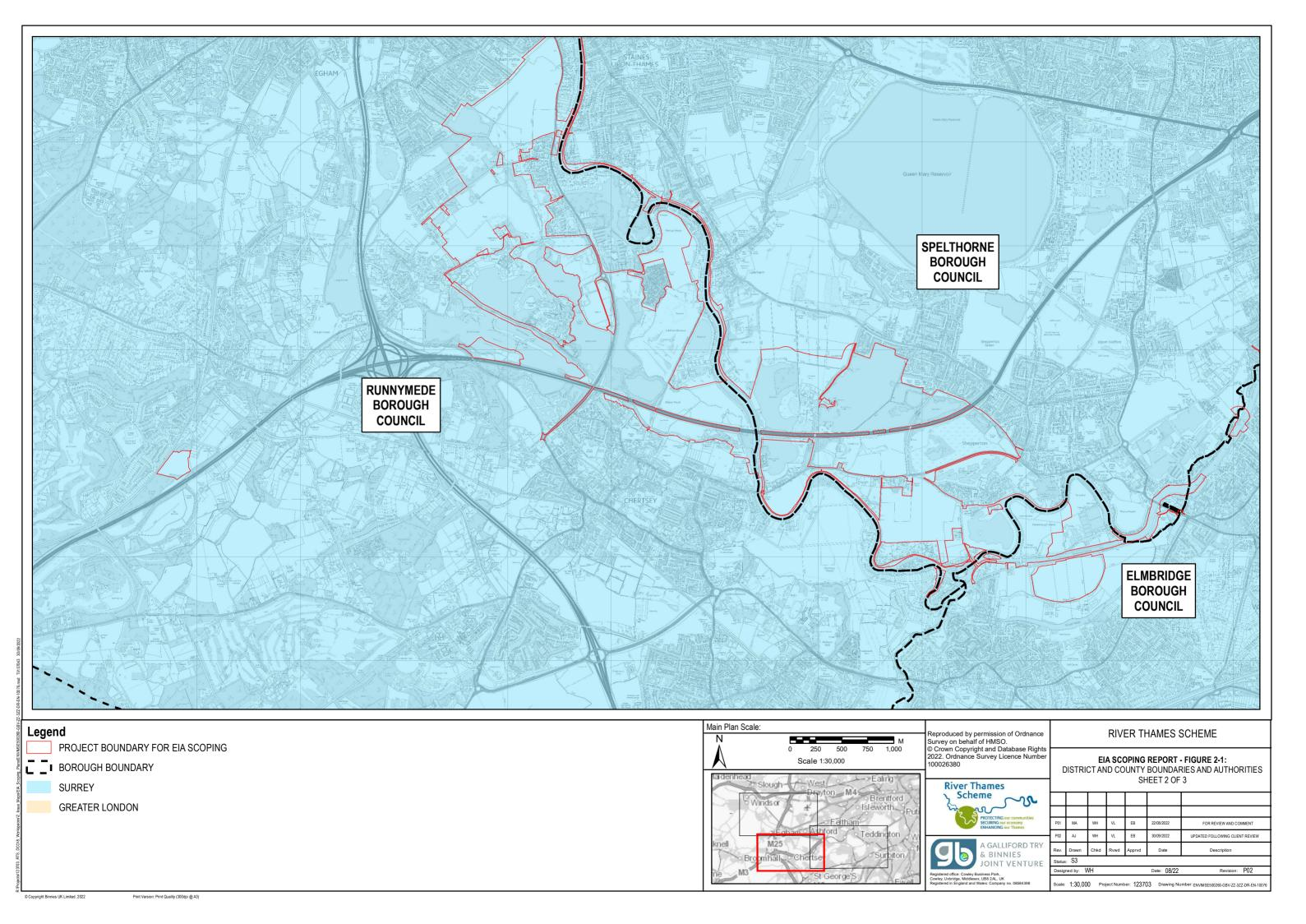


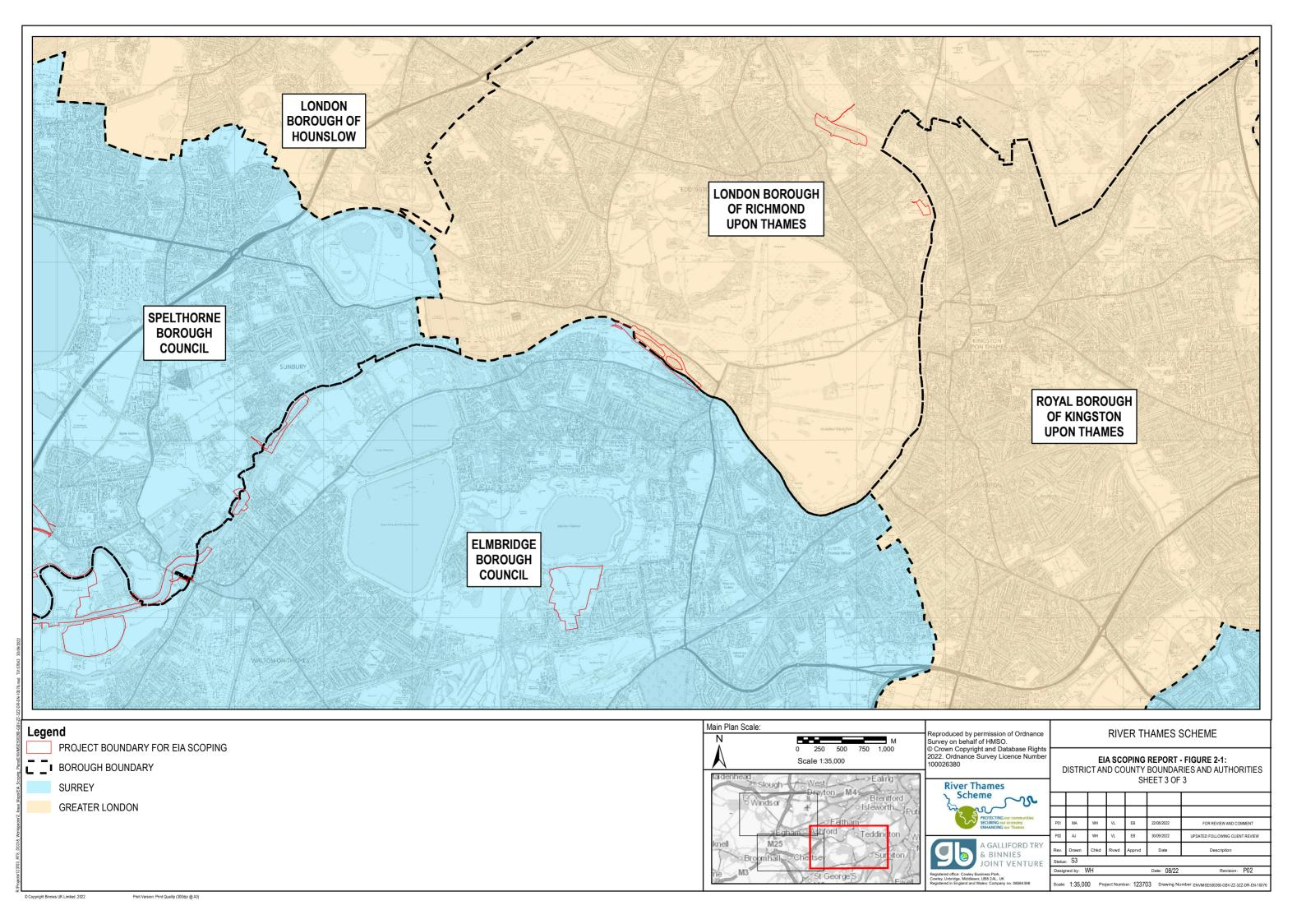
EIA SCOPING REPORT - FIGURE 1-2: PROJECT OVERVIEW SHEET 3 OF 3

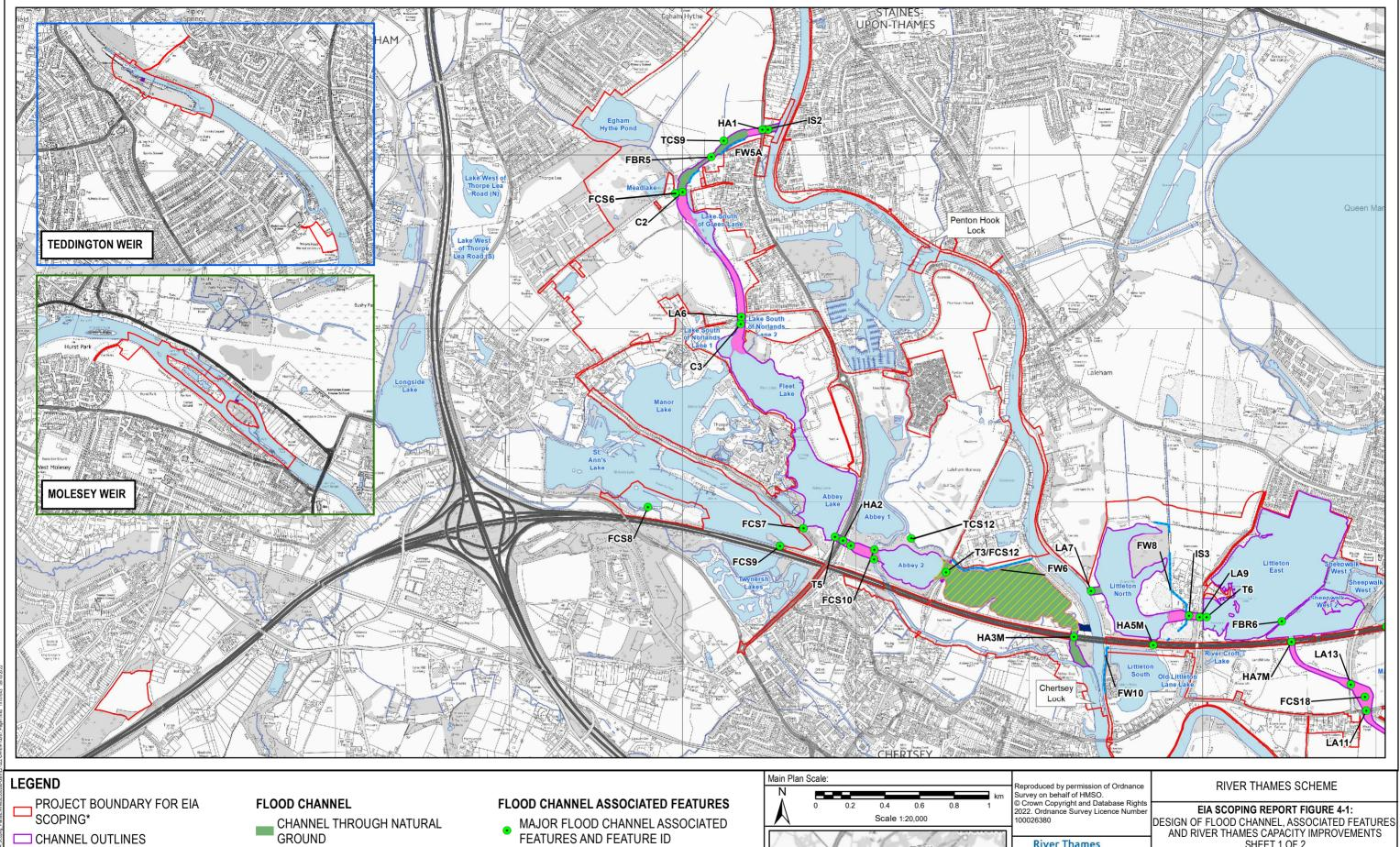
P01	TW	KQ	KQ	VL	11/08/2022	FOR INFORMATION
P02	AT	WH	VL	EB	31/08/2022	FOR REVIEW AND COMMENT
P03	MA	WH	VL	EB	22/09/2022	UPDATED FOLLOWING CLIENT REVIEW
Rev.	Drawn	Chkd	Rvwd	Apprvd	Date	Description
Status: S3						

Scale: 1:30,000 Project Number: 123703 Drawing Number: ENVIMSE500260-GBV-ZZ-3ZZ-DR-EN-1007









WATERBODY

ABBEY MEADS FLOODWAY

- CHANNEL THROUGH LANDFILL/MADE GROUND
- **SPILLWAY**

FLOOD EMBANKMENTS AND EROSION **PROTECTION**

Feltham Ashford St George'S

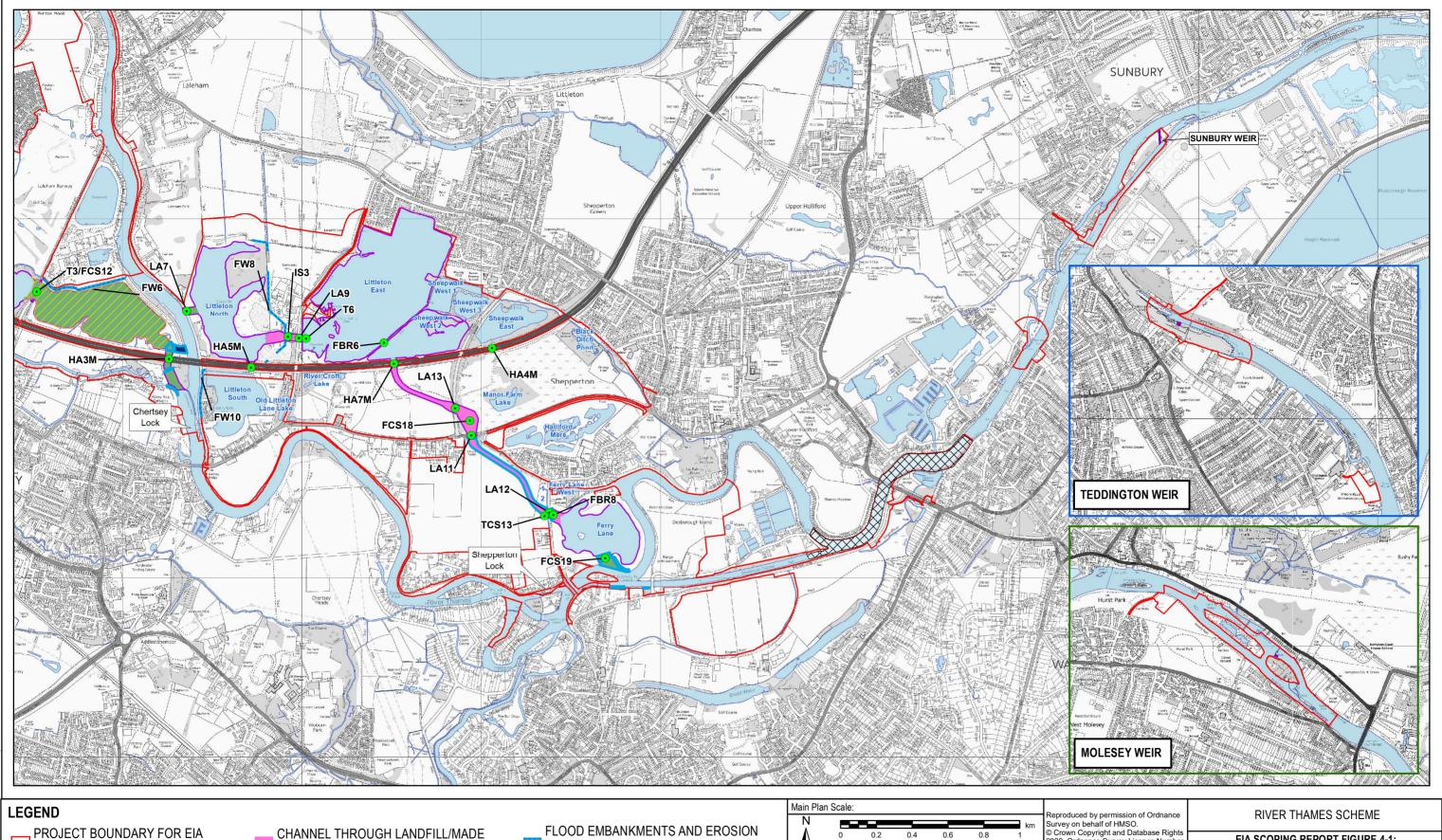
River Thames Scheme

A GALLIFORD TRY & BINNIES JOINT VENTURE

AND RIVER THAMES CAPACITY IMPROVEMENTS
SHEET 1 OF 2

ale: 1:20,000 Project Number: 123703 Drawing Number: ENVIMSE500260-GBV-ZZ-3ZZ-DR-EN-

* For full Project Boundary for EIA Scoping, please refer to Figure 1-2: Project Overview



PROJECT BOUNDARY FOR EIA SCOPING*

CHANNEL OUTLINES

WATERBODY

FLOOD CHANNEL

GROUND

SPILLWAY ABBEY MEADS FLOODWAY

GROUND

FLOOD CHANNEL ASSOCIATED FEATURES

• MAJOR FLOOD CHANNEL ASSOCIATED FEATURES AND FEATURE ID

FLOOD EMBANKMENTS AND EROSION PROTECTION

RIVER THAMES CAPACITY IMPROVEMENTS

THAMES WEIR CAPACITY IMPROVEMENTS

BED LOWERING DOWNSTREAM OF DESBOROUGH CUT

Scale 1:20.000 Egham Ashford Broomhall

St George'S

Reproduced by permission of Ordnance Survey on behalf of HMSO. © Crown Copyright and Database Rights 2022. Ordnance Survey Licence Number

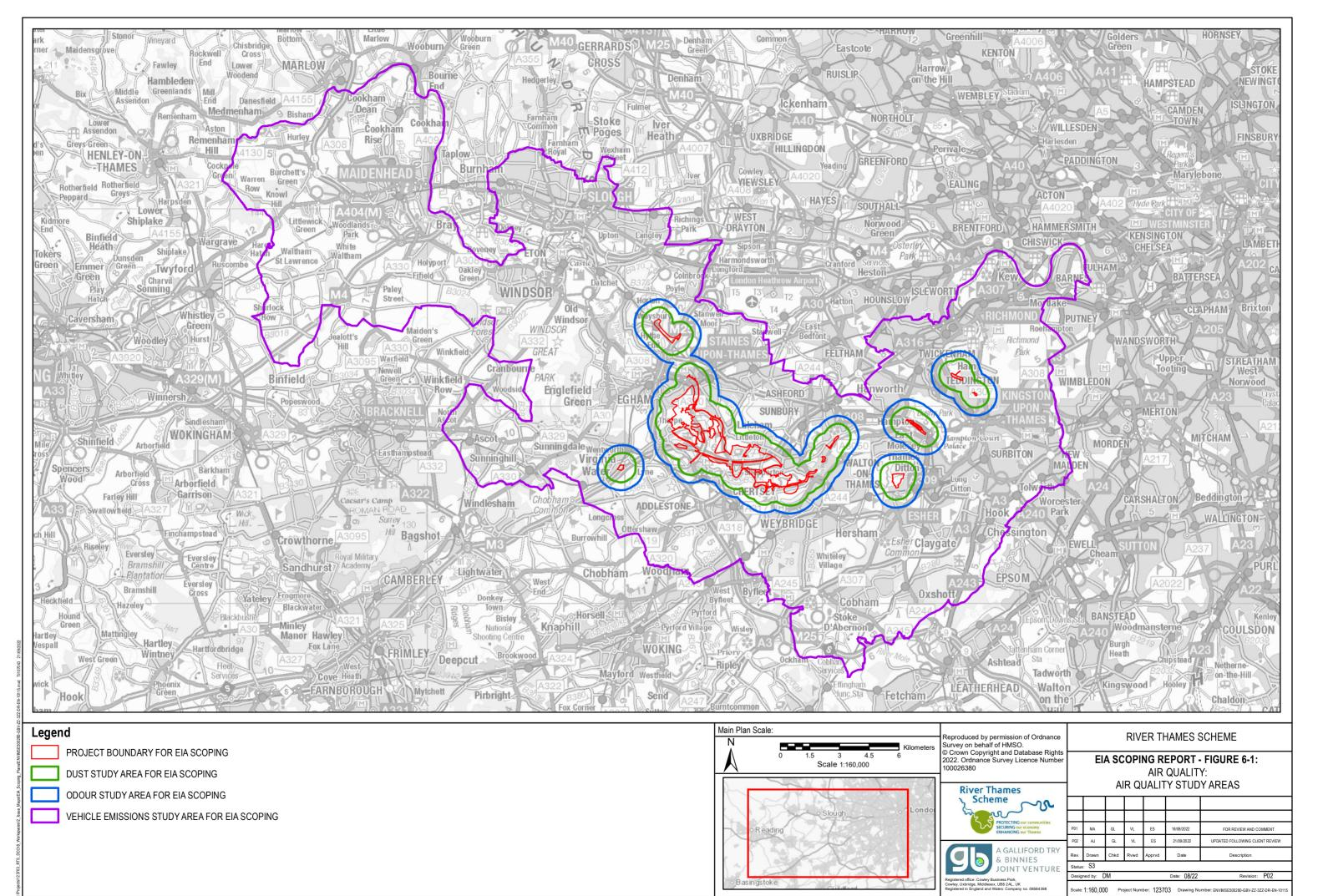
River Thames Scheme

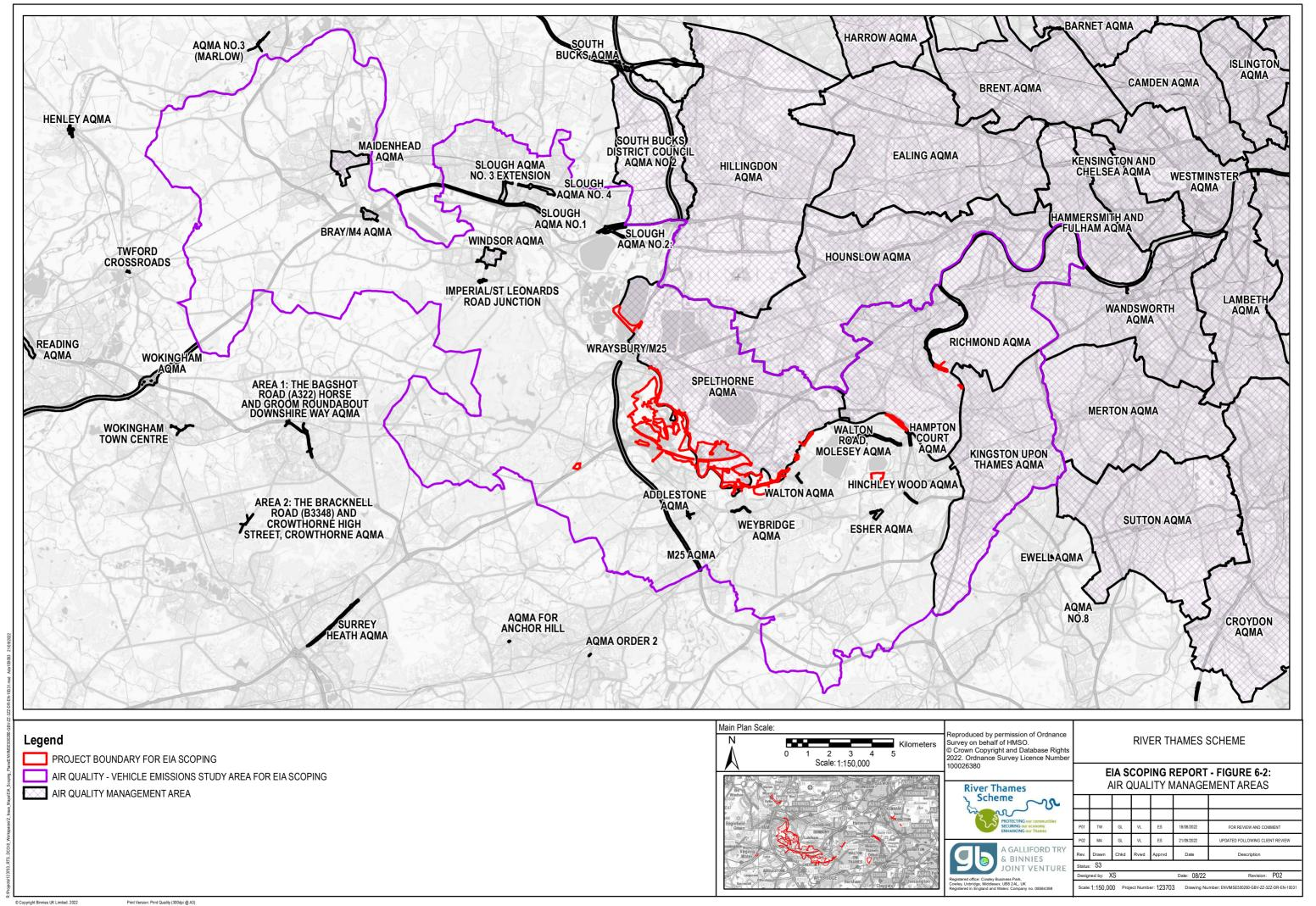


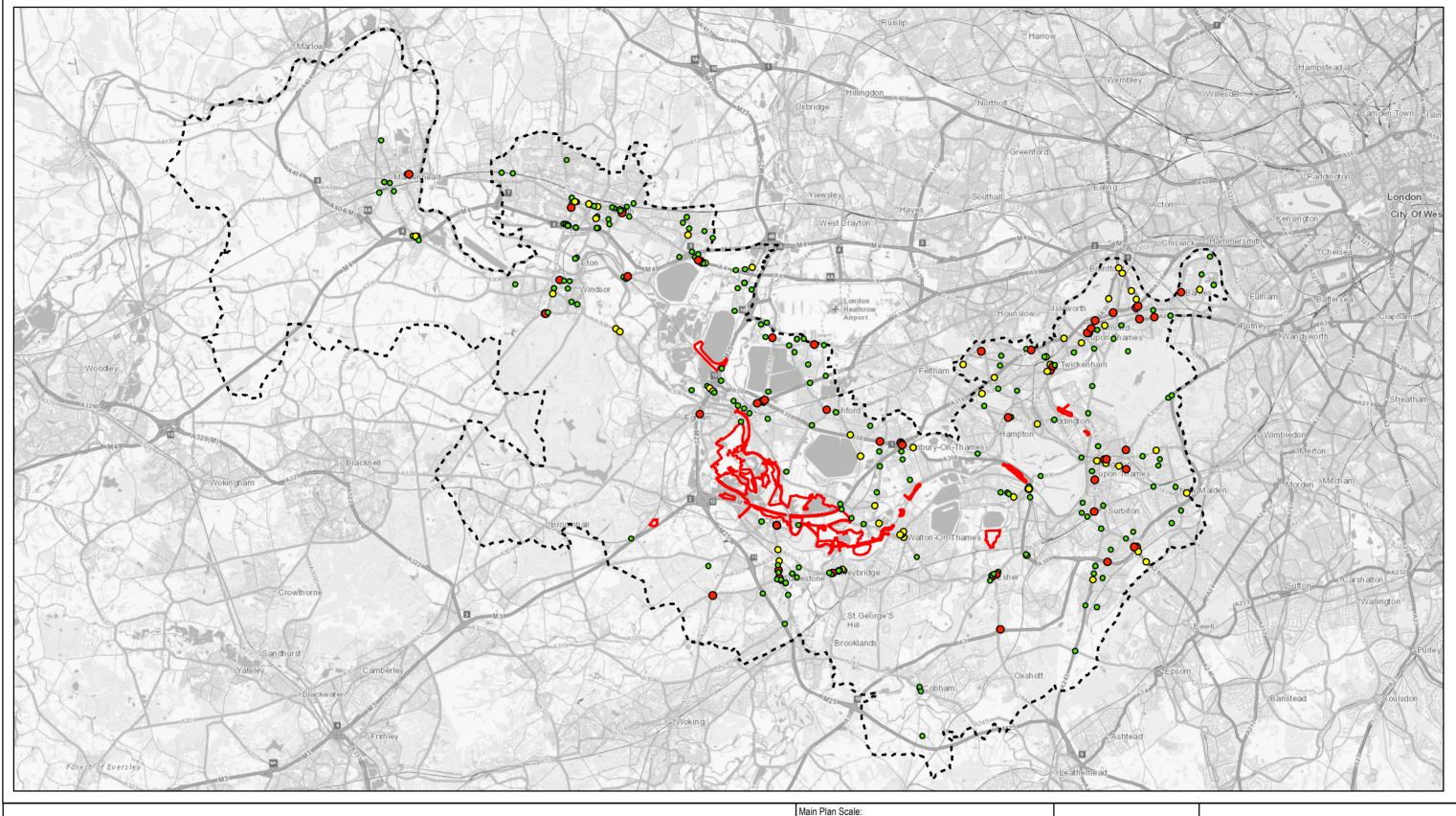
EIA SCOPING REPORT FIGURE 4-1: DESIGN OF FLOOD CHANNEL, ASSOCIATED FEATURES AND RIVER THAMES CAPACITY IMPROVEMENTS
SHEET 2 OF 2

* For full Project Boundary for EIA Scoping, please refer to figure 1-2: Project Overview

CHANNEL THROUGH NATURAL







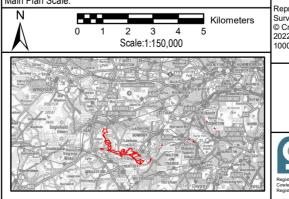


PROJECT BOUNDARY FOR EIA SCOPING

AIR QUALITY - VEHICLE EMISSIONS STUDY AREA FOR EIA SCOPING

2019 ANNUAL MEAN NO2 MONITORING RESULTS

- <36 μG M⁻³
- O 36 40 μG M⁻³
- EXCEEDING 40 μG M ⁻³



Reproduced by permission of Ordnance Survey on behalf of HMSO. © Crown Copyright and Database Rights 2022. Ordnance Survey Licence Number 100026380

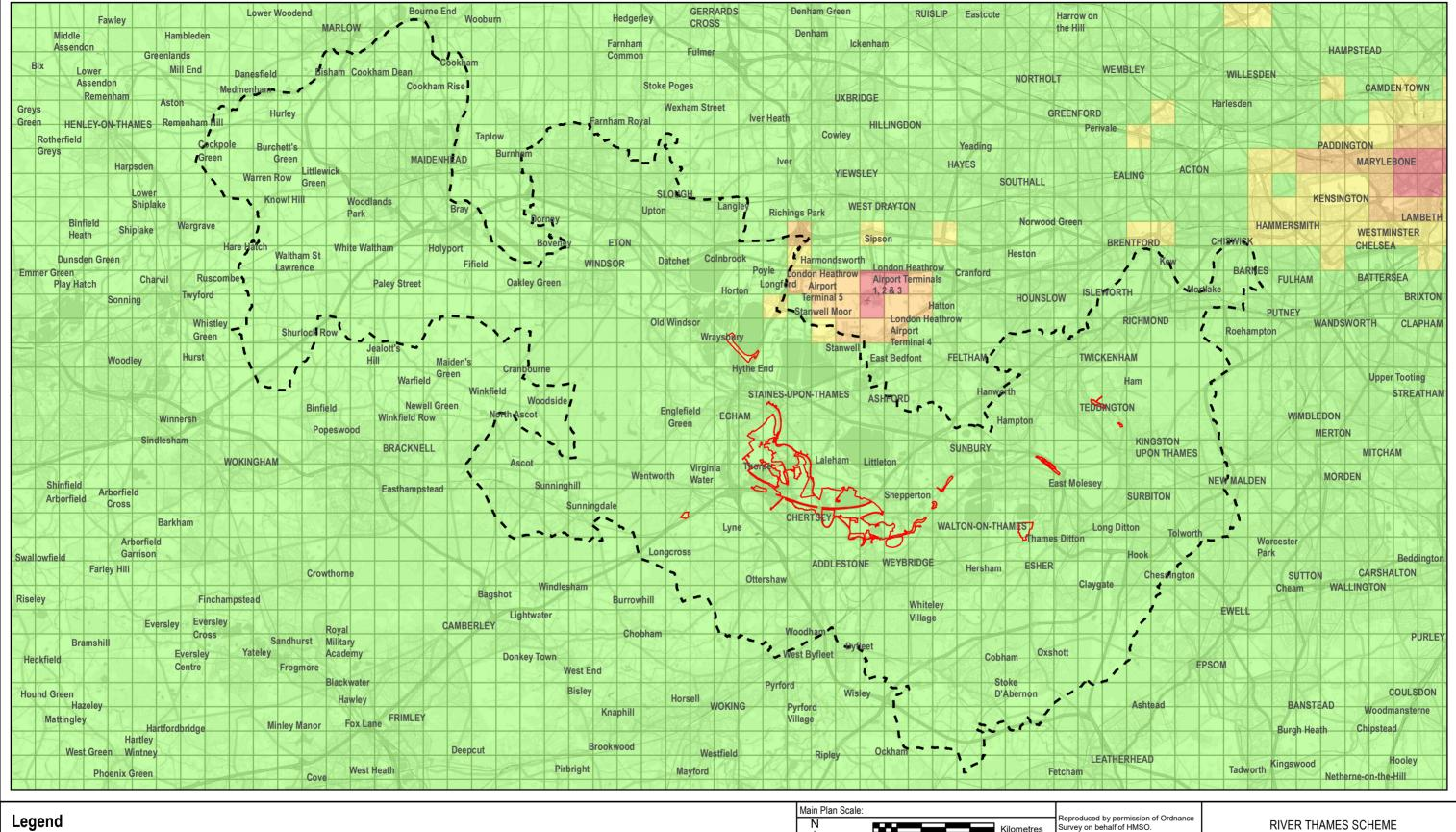
River Thames Scheme A GALLIFORD TRY & BINNIES

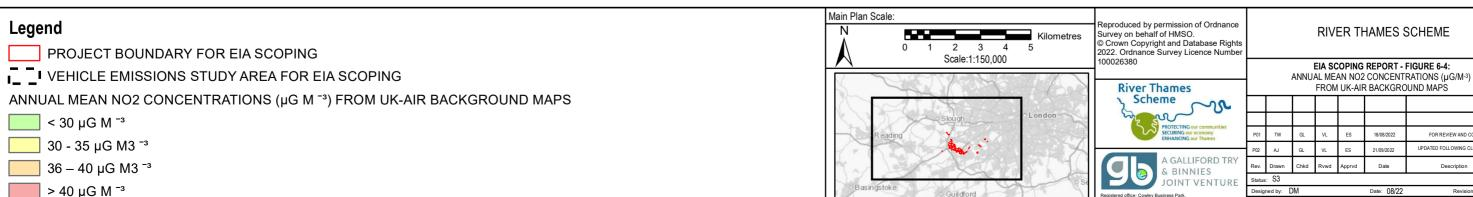
RIVER THAMES SCHEME

EIA SCOPING REPORT - FIGURE 6-3: 2019 ANNUAL MEAN NO2 MONITORING RESULTS

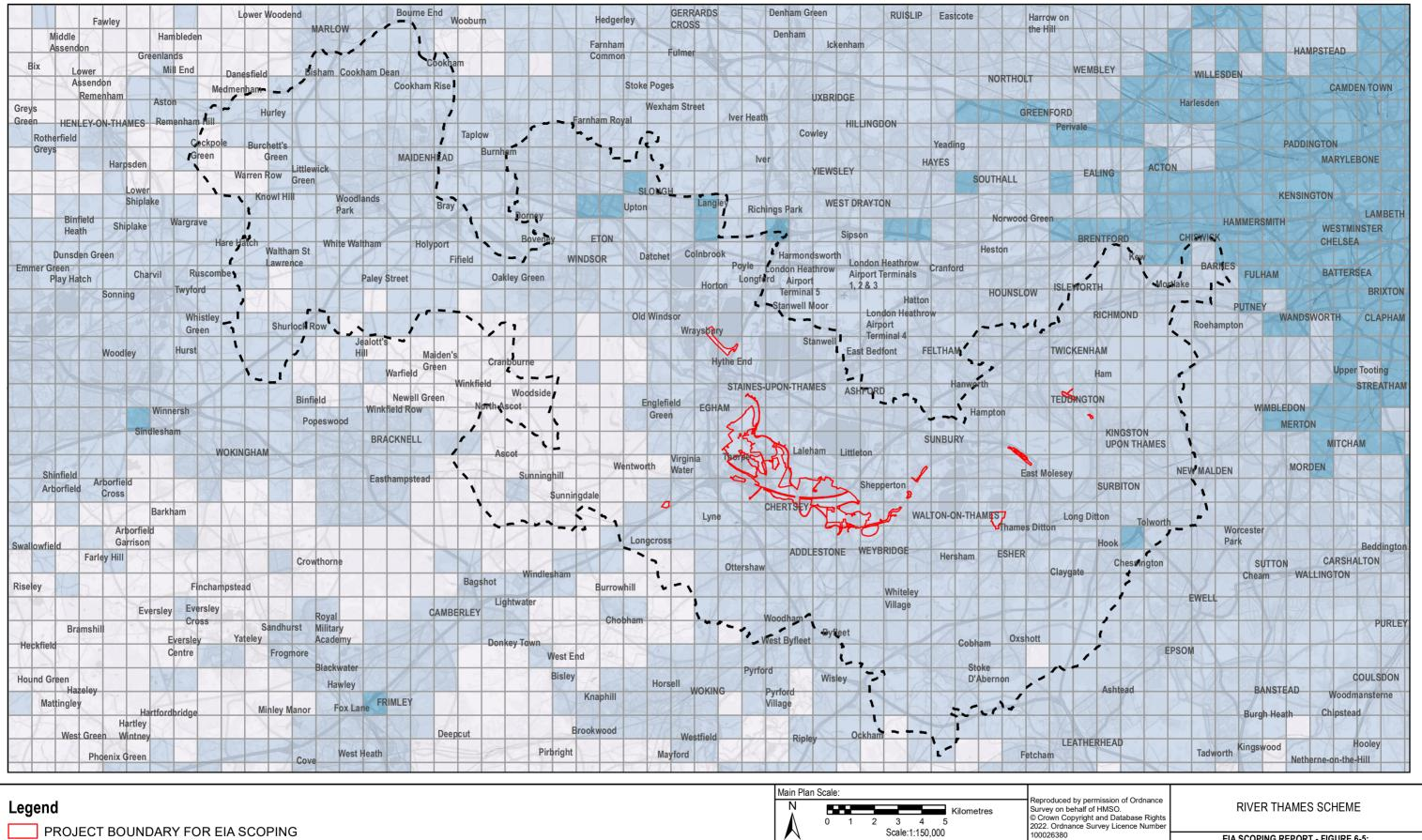
Scale:1:150,000 Project Number: 123703 Drawing Number: ENVINSE500260-GBV-ZZ-3ZZ-DR-EN-100

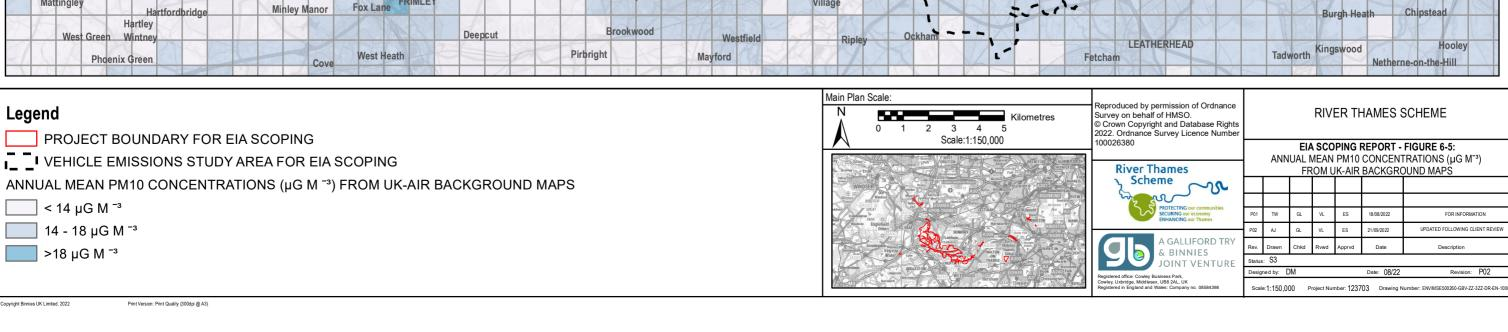
JOINT VENTURE

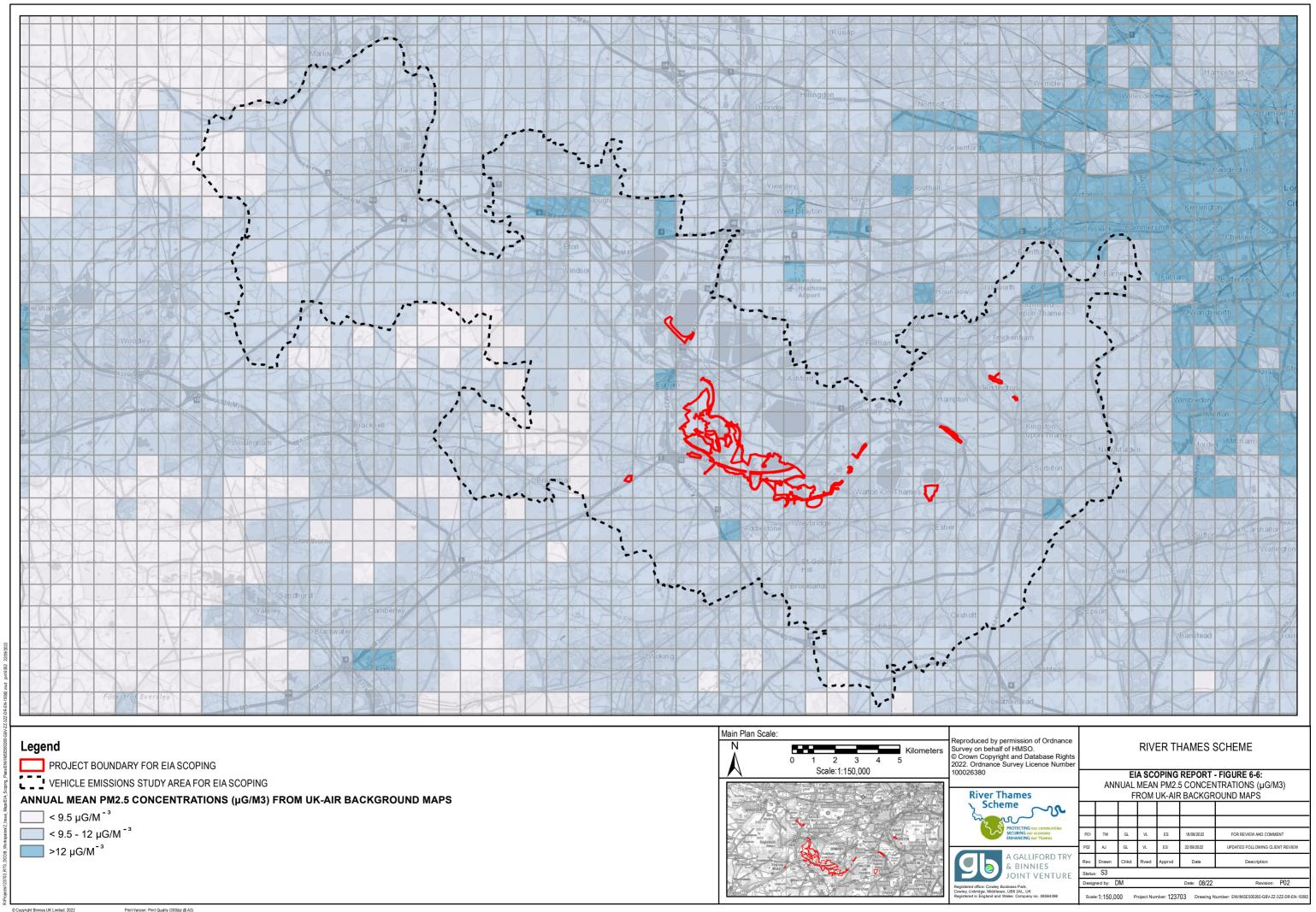


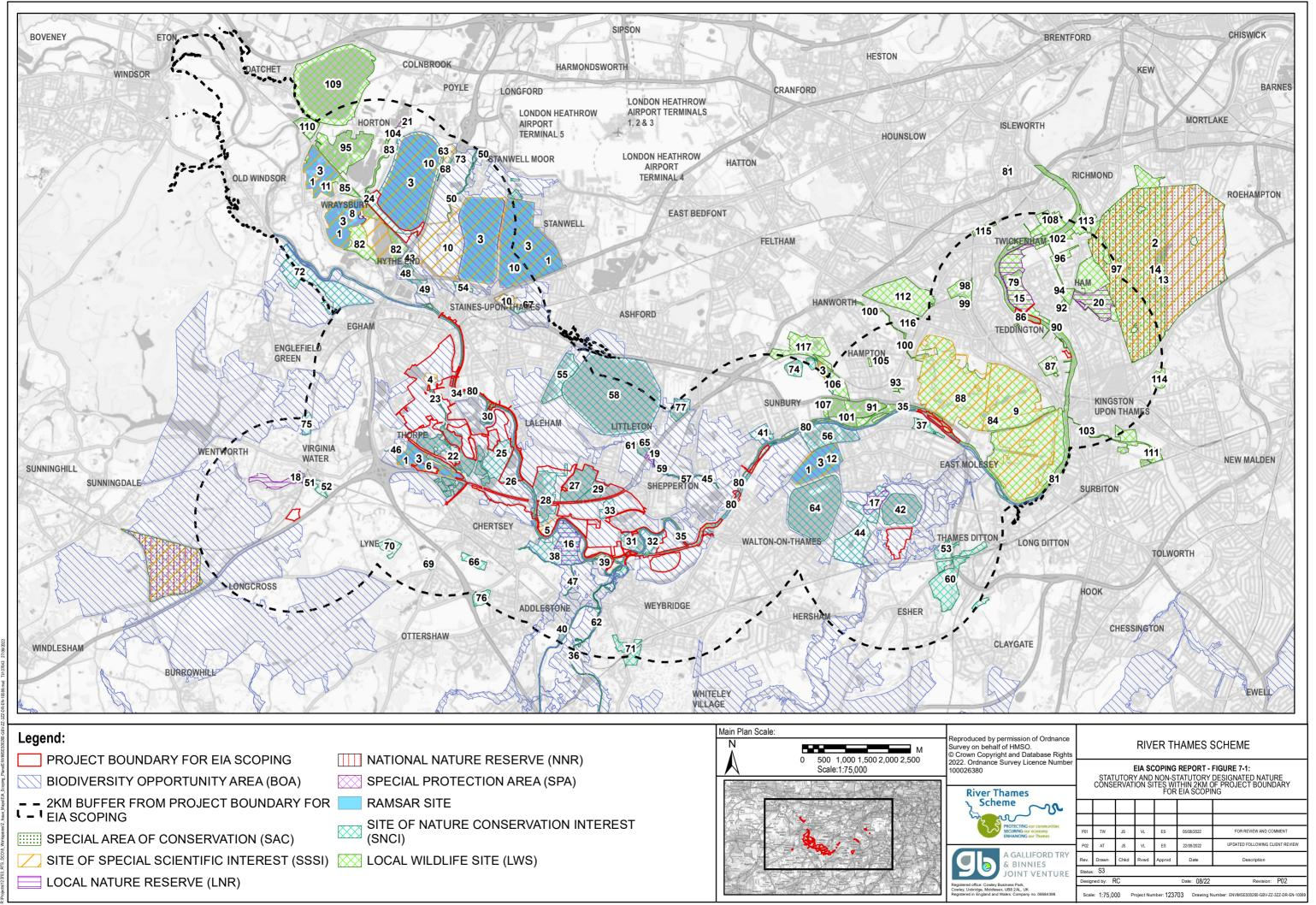


Scale:1:150,000 Project Number: 123703 Drawing Number: ENVIMSE500260-GBV-ZZ-3ZZ-DR-EN-







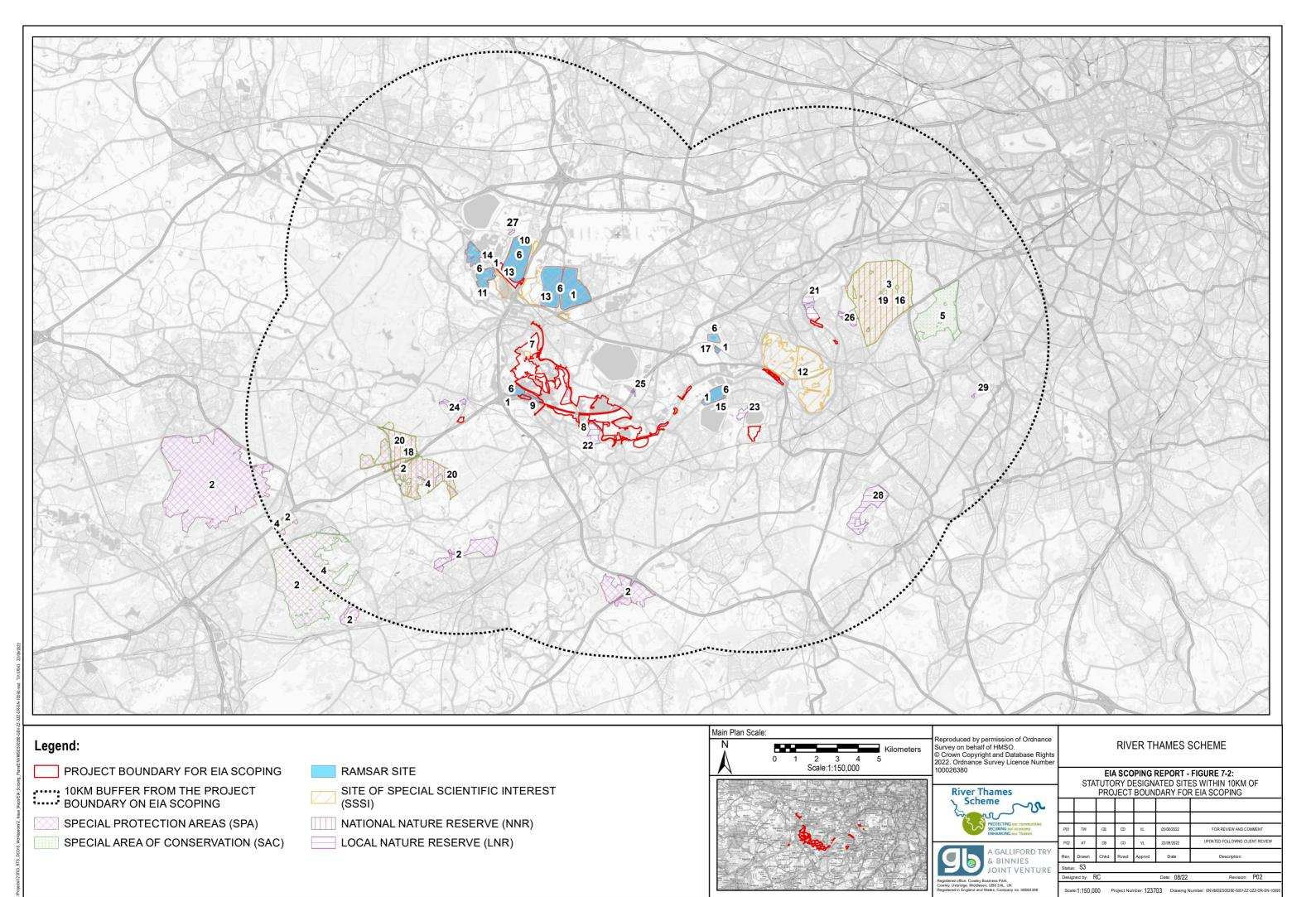


Site ID	Designation	Category	Name	Distance from Project Boundary for EIA Scoping (km)
1	Special Protection Area (SPA)	Statutory	South West London Waterbodies	0.00
2	Special Areas of Conservation (SAC)	Statutory	Richmond Park	1.29
3	RAMSAR	Statutory	South West London Waterbodies	0.00
4	Site of Special Scientific Interest (SSSI)	Statutory	Thorpe Hay Meadow	0.00
5	Site of Special Scientific Interest (SSSI)	Statutory	Dumsey Meadow	0.00
6	Site of Special Scientific Interest (SSSI)	Statutory	Thorpe Park No. 1 Gravel Pit	0.00
7	Site of Special Scientific Interest (SSSI)	Statutory	Wraysbury Reservoir	0.00
8	Site of Special Scientific Interest (SSSI)	Statutory	Wraysbury & Hythe End Gravel Pits	0.03
9	Site of Special Scientific Interest (SSSI)	Statutory	Bushy Park and Home Park	0.04
10	Site of Special Scientific Interest (SSSI)	Statutory	Staines Moor	0.06
11	Site of Special Scientific Interest (SSSI)	Statutory	Wraysbury No. 1 Gravel Pit	0.75
12	Site of Special Scientific Interest (SSSI)	Statutory	Knight & Bessborough Reservoirs	0.80
13	Site of Special Scientific Interest (SSSI)	Statutory	Richmond Park	1.29
14	National Nature Reserve (NNR)	Statutory	Richmond Park	1.29
15	Local Nature Reserve (LNR)	Statutory	Ham Lands	0.00
16	Local Nature Reserve (LNR)	Statutory	Chertsey Meads	0.04
17	Local Nature Reserve (LNR)	Statutory	Molesey Heath	0.50
18	Local Nature Reserve (LNR)	Statutory	Riverside Walk, Virginia Water	0.57
19	Local Nature Reserve (LNR)	Statutory	Ash Link	0.80
20	Local Nature Reserve (LNR)	Statutory	Ham Common, Richmond, London	0.89
21	Local Nature Reserve (LNR)	Statutory	Arthur Jacob Nature Reserve	1.41
22	Site of Nature Conservation Interest (SNCI)	Non-Statutory	Abbey Lake Complex SNCI	0.00
23	Site of Nature Conservation Interest (SNCI)	Non-Statutory	Chertsey Bourne at Abbey Lake Complex SNCI	0.00
24	Site of Nature Conservation Interest (SNCI)	Non-Statutory	Wraysbury Reservoir SNCI	0.00
25	Site of Nature Conservation Interest (SNCI)	Non-Statutory	Laleham Burway Golf Course SNCI	0.00
26	Site of Nature Conservation Interest (SNCI)	Non-Statutory	Chertsey Water Works - Well Field SNCI	0.00
27	Site of Nature Conservation Interest (SNCI)	Non-Statutory	Littleton Lake SNCI	0.00
28	Site of Nature Conservation Interest (SNCI)	Non-Statutory	Shepperton Quarry SNCI	0.00
29	Site of Nature Conservation Interest (SNCI)	Non-Statutory	Sheepwalk Lake SNCI	0.00

30	Site of Nature Conservation Interest (SNCI)	Non-Statutory	Penton Hook Island SNCI	0.00
31	Site of Nature Conservation Interest (SNCI)	Non-Statutory	Ferris Meadows SNCI	0.00
32	Site of Nature Conservation Interest (SNCI)	Non-Statutory	Desborough Island SNCI	0.00
33	Site of Nature Conservation Interest (SNCI)	Non-Statutory	Charlton Quarry SNCI	0.00
34	Site of Nature Conservation Interest (SNCI)	Non-Statutory	River Thames - Runnymede SNCI	0.00
35	Site of Nature Conservation Interest (SNCI)	Non-Statutory	River Thames - Elmbridge SNCI	0.00
36	Site of Nature Conservation Interest (SNCI)	Non-Statutory	River Wey - Elmbridge SNCI	0.01
37	Site of Nature Conservation Interest (SNCI)	Non-Statutory	Hurst Park (incl. Hurst Minor and Hurst Meadows) SNCI	0.03
38	Site of Nature Conservation Interest (SNCI)	Non-Statutory	Chertsey Meads SNCI	0.04
39	Site of Nature Conservation Interest (SNCI)	Non-Statutory	Chertsey Bourne at Chertsey Meads SNCI	0.05
40	Site of Nature Conservation Interest (SNCI)	Non-Statutory	Wey Navigation (including Addlestone Mill Pond) SNCI	0.07
41	Site of Nature Conservation Interest (SNCI)	Non-Statutory	Sunbury Park SNCI	0.08
42	Site of Nature Conservation Interest (SNCI)	Non-Statutory	Island Barn Reservoir SNCI	0.10
43	Site of Nature Conservation Interest (SNCI)	Non-Statutory	Moor Lane Nature Reserve SNCI	0.20
44	Site of Nature Conservation Interest (SNCI)	Non-Statutory	Field Common / Hersham Pits SNCI	0.27
45	Site of Nature Conservation Interest (SNCI)	Non-Statutory	River Ash: Gaston Bridge to Watersplash Farm SNCI	0.33
46	Site of Nature Conservation Interest (SNCI)	Non-Statutory	The Moat, Woodcock Farm SNCI	0.34
47	Site of Nature Conservation Interest (SNCI)	Non-Statutory	Woburn Park Stream SNCI	0.36
48	Site of Nature Conservation Interest (SNCI)	Non-Statutory	Hilda May Lake SNCI	0.53
49	Site of Nature Conservation Interest (SNCI)	Non-Statutory	Church Lammas SNCI	0.53
50	Site of Nature Conservation Interest (SNCI)	Non-Statutory	River Colne (from County Boundary to Staines Moor), Stanwell Moor SNCI	0.55
51	Site of Nature Conservation Interest (SNCI)	Non-Statutory	Riverside Walk, The Bourne SNCI	0.55
52	Site of Nature Conservation Interest (SNCI)	Non-Statutory	Trumps Mill SNCI	0.56
53	Site of Nature Conservation Interest (SNCI)	Non-Statutory	Ditton Common Golf Course SNCI	0.61
54	Site of Nature Conservation Interest (SNCI)	Non-Statutory	Birch Green by River Ash SNCI	0.64
55	Site of Nature Conservation Interest (SNCI)	Non-Statutory	West of Queen Mary Reservoir SNCI	0.70
56	Site of Nature Conservation Interest (SNCI)	Non-Statutory	Molesey Reservoir SNCI	0.78
57	Site of Nature Conservation Interest (SNCI)	Non-Statutory	River Ash SNCI: Splash Meadow to Gaston Bridge SNCI	0.78

58	Site of Nature Conservation Interest (SNCI)	Non-Statutory	Queen Mary Reservoir SNCI	0.78
59	Site of Nature Conservation Interest (SNCI)	Non-Statutory	River Ash: Splash Meadow SNCI	0.83
60	Site of Nature Conservation Interest (SNCI)	Non-Statutory	Littleworth Common SNCI	0.87
61	Site of Nature Conservation Interest (SNCI)	Non-Statutory	Littleton Lake - Shepperton Green Reservoir SNCI	0.88
62	Site of Nature Conservation Interest (SNCI)	Non-Statutory	River Wey - Runnymede SNCI	0.91
63	Site of Nature Conservation Interest (SNCI)	Non-Statutory	West of Poyle Meadows SNCI	1.00
64	Site of Nature Conservation Interest (SNCI)	Non-Statutory	Queen Elizabeth II Reservoir SNCI	1.03
65	Site of Nature Conservation Interest (SNCI)	Non-Statutory	River Ash: Shepperton Green SNCI	1.06
66	Site of Nature Conservation Interest (SNCI)	Non-Statutory	Pannells Farm SNCI	1.15
67	Site of Nature Conservation Interest (SNCI)	Non-Statutory	Shortwood Common North SNCI	1.22
68	Site of Nature Conservation Interest (SNCI)	Non-Statutory	East of Poyle Meadows SNCI	1.25
69	Site of Nature Conservation Interest (SNCI)	Non-Statutory	Hardwick Court Farm Fields SNCI	1.30
70	Site of Nature Conservation Interest (SNCI)	Non-Statutory	Fan Grove SNCI	1.37
71	Site of Nature Conservation Interest (SNCI)	Non-Statutory	The Heath SNCI	1.51
72	Site of Nature Conservation Interest (SNCI)	Non-Statutory	Runnymede SNCI (including Cooper's Hill and Cooper's Hill Slopes)	1.53
73	Site of Nature Conservation Interest (SNCI)	Non-Statutory	Greenham's Fishing Pond SNCI 1.6	
74	Site of Nature Conservation Interest (SNCI)	Non-Statutory	Kempton Lake & Half Moon Covert SNCI	1.70
75	Site of Nature Conservation Interest (SNCI)	Non-Statutory	The Dell - Ancient Woodland SNCI	1.71
76	Site of Nature Conservation Interest (SNCI)	Non-Statutory	Simplemarsh Farm SNCI	1.76
77	Site of Nature Conservation Interest (SNCI)	Non-Statutory	Ashford Plant SNCI	1.76
78	Site of Nature Conservation Interest (SNCI)	Non-Statutory	Redhouse Reservoir SNCI	1.86
79	Local Wildlife Site	Non-Statutory	Ham Lands	0.00
80	Local Wildlife Site	Non-Statutory	River Thames (and towpath) Spelthorne	0.00
81	Local Wildlife Site	Non-Statutory	River Thames and tidal tributaries	0.00
82	Local Wildlife Site	Non-Statutory	Wraysbury II Gravel Pits	0.01
83	Local Wildlife Site	Non-Statutory	Colne Brook	0.03
84	Local Wildlife Site	Non-Statutory	Bushy Park and Home Park	0.04
85	Local Wildlife Site	Non-Statutory	Wraysbury I Gravel Pits	0.15
86	Local Wildlife Site	Non-Statutory	Churchyard of St Mary with St Alban, Teddington	0.15
87	Local Wildlife Site	Non-Statutory	The Copse at Hampton Wick and Normansfield Hospital	0.20

88	Local Wildlife Site	Non-Statutory	Hampton Court House Grounds	0.21
90	Local Wildlife Site	Non-Statutory	Royal Park Gate Open Space	0.30
91	Local Wildlife Site	Non-Statutory	Hampton Water Treatment Works	0.34
92	Local Wildlife Site	Non-Statutory	Cassel Hospital	0.52
93	Local Wildlife Site	Non-Statutory	Beveree Wildlife Site	0.55
94	Local Wildlife Site	Non-Statutory	Ham Common west	0.62
95	Local Wildlife Site	Non-Statutory	Horton and Kingsmead Lakes	0.69
96	Local Wildlife Site	Non-Statutory	The Copse, Holly Hedge Field and Ham Avenues	0.77
97	Local Wildlife Site	Non-Statutory	Richmond Park and associated areas	0.89
98	Local Wildlife Site	Non-Statutory	Strawberry Hill Golf Course	1.00
99	Local Wildlife Site	Non-Statutory	Teddington Cemetery	1.04
100	Local Wildlife Site	Non-Statutory	Longford River in Richmond	1.18
101	Local Wildlife Site	Non-Statutory	Stain Hill & Sunnyside Reservoirs	1.25
102	Local Wildlife Site	Non-Statutory	Petersham Lodge Wood and Ham House Meadows	1.27
103	Local Wildlife Site	Non-Statutory	Hogsmill River in Central Kingston	1.36
104	Local Wildlife Site	Non-Statutory	Arthur Jacobs Nature Reserve	1.41
105	Local Wildlife Site	Non-Statutory	Hampton Cemetery	1.44
106	Local Wildlife Site	Non-Statutory	Hydes Field	1.44
107	Local Wildlife Site	Non-Statutory	Portlane Brook and Meadow	1.46
108	Local Wildlife Site	Non-Statutory	Marble Hill Park and Orleans House Gardens	1.53
109	Local Wildlife Site	Non-Statutory	Queen Mother Reservoir	1.68
110	Local Wildlife Site	Non-Statutory	Datchet Common and Gravel Pits	1.86
111	Local Wildlife Site	Non-Statutory	Kingston Cemetery	1.87
112	Local Wildlife Site	Non-Statutory	Fulwell and Twickenham Golf Courses	1.87
113	Local Wildlife Site	Non-Statutory	Petersham Meadows	1.88
114	Local Wildlife Site	Non-Statutory	Coombe Wood Golf Course	1.89
115	Local Wildlife Site	Non-Statutory	Twickenham Junction Rough	1.93
116	Local Wildlife Site	Non-Statutory	St James' Churchyard, Hampton Hill	1.98
117	Local Wildlife Site	Non-Statutory	Kempton Waterworks	1.98



Site ID	Designation	Name	Distance from Project Boundary for EIA Scoping (km)
1	Special Protection Areas (SPA)	South West London Waterbodies	0.00
2	Special Protection Areas (SPA)	Thames Basin Heaths	3.38
3	Special Area of Conservation (SAC)	Richmond Park	1.29
4	Special Area of Conservation (SAC)	Thursley, Ash, Pirbright & Chobham	2.09
5	Special Area of Conservation (SAC)	Wimbledon Common	3.74
6	RAMSAR	South West London Waterbodies	0.00
7	Site of Special Scientic Interest (SSSI)	Thorpe Hay Meadow	0.00
8	Site of Special Scientic Interest (SSSI)	Dumsey Meadow	0.00
9	Site of Special Scientic Interest (SSSI)	Thorpe Park No. 1 Gravel Pit	0.00
10	Site of Special Scientic Interest (SSSI)	Wraysbury Reservoir	0.00
11	Site of Special Scientic Interest (SSSI)	Wraysbury & Hythe End Gravel Pits	0.03
12	Site of Special Scientic Interest (SSSI)	Bushy Park and Home Park	0.04
13	Site of Special Scientic Interest (SSSI)	Staines Moor	0.06
14	Site of Special Scientic Interest (SSSI)	Wraysbury No. 1 Gravel Pit	0.75
15	Site of Special Scientic Interest (SSSI)	Knight & Bessborough Reservoirs	0.80
16	Site of Special Scientic Interest (SSSI)	Richmond Park	1.29
17	Site of Special Scientic Interest (SSSI)	Kempton Park Reservoirs	2.03
18	Site of Special Scientic Interest (SSSI)	Chobham Common	2.09
19	National Nature Reserve (NNR)	Richmond Park	1.29
20	National Nature Reserve (NNR)	Chobham Common	2.09
21	Local Nature Reserve (NNR)	Ham Lands	0.00
22	Local Nature Reserve (NNR)	Chertsey Meads	0.04
23	Local Nature Reserve (NNR)	Molesey Heath	0.50
24	Local Nature Reserve (NNR)	Riverside Walk, Virginia Water	0.57
25	Local Nature Reserve (NNR)	Ash Link	0.80
26	Local Nature Reserve (NNR)	Ham Common, Richmond, London	0.89
27	Local Nature Reserve (NNR)	Arthur Jacob Nature Reserve	1.40
28	Local Nature Reserve (NNR)	Horton Country Park	5.81
29	Local Nature Reserve (NNR)	Cherry Wood	6.88